



### NSW Marine Estate Management Strategy 2018-2028 - Initiative 1: Improving water quality and reducing litter

Aims to mitigate against the impacts of diffuse pollutants (nutrient and sediment loads)

LLS delivering against three sub-actions:

- Sub-action 1.3.2 riparian rehabilitation
- Sub-action 1.3.4 bank protection (erosion control)
  Sub-action 1.3.6 erosion from rural roads/tracks.

### LLS coordinating a \$9.75M program over 2 years

- North Coast LLS \$4M (Richmond pilot) Lead Coordinator
- Hunter LLS \$2.5M
- South East LLS \$3.3M

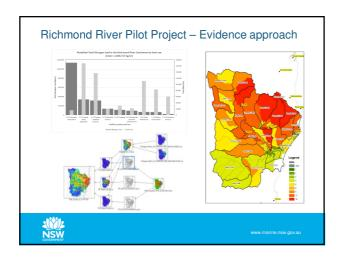


# Richmond River Pilot Project - Evidence approach

- Multi-criteria Analysis Shell for Spatial Decision Support (MCAS-S)
- Endorsed by the Risk Based Framework (RBF) developed by OEH and Ecohealth results
- Prioritised sub catchments based on:
- sediment and nutrient loads by land use using a load export analysis 'likelihood' & 'consequence' of an impact on marine environmental assets







# Site Selection - Erosion EOI for priority sites to key stakeholders Proximity to protected aquatic communities Rate of erosion (~500mm/yr compared to natural rates ~50mm/yr) Geomorphic condition (recovery potential) Suitability for habitat enhancement Capacity for ongoing commitment to land management





# Progress so far - Erosion

- Sites for Yr 1 and Yr 2 selected
- Yr 1 site deed executed
- 30 logs and 30 reefballs used in Yr 1 works
- Soil Con engaged to undertake work Stage 1 completed end of July
- Achieved 600m of stabilisation over two sites





## Progress so far - Roads and Tracks

- Grant executed with Ballina Shire Council to prevent 1300 tonnes of road base material entering Emigrant Ck per flood
- Includes significant in-kind (\$)
- 5 Council managed sites complete
- 1 private road site complete
- Exceeded Yr 1 target (4 sites)
- 3200m of road sealed

NSW







# Progress so far - Riparian

- Sites for Yr 1 selected, selection of Yr 2 sites underway
- Over 20 kms/35Ha completed
- 15 land management deeds finalised
- Yr 1 target achieved on track for Yr 2



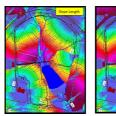
NSW

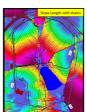






# Progress so far - Riparian - LIDAR Value adding









3

